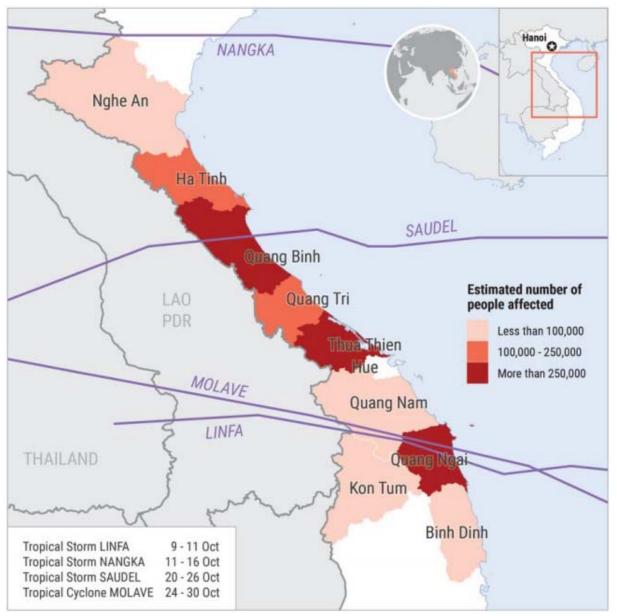
Central Vietnam FLOODS			
Areas	Central Vietnam	Death Toll	230
	Nghe An, Ha Tinh, Quang Binh, Quang Tri, Tua Thien Hue, Danang, Quan Nam, Quang Ngai, Kon Tum, and Binh Dinh		
Period	October, 2020	Missing	_
Outline	Record rainfall and consecutive storms and typhoons brought widespread flooding and landslides to the region. Numbers of houses, infrastructure and farm land were damaged. It was described as the worst floods in decades.		

Based on information from media and humanitarian / government organizations

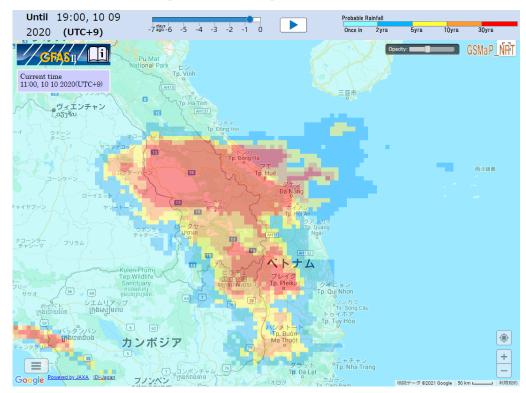


Source: Reliefweb https://reliefweb.int/sites/reliefweb.int/files/resources/VNM-ResponsePlan-201031.pdf



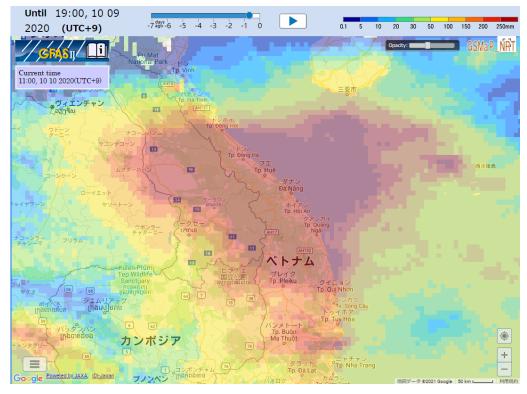
Precipitation Data by GFASII (Global Flood Alert System Ver.2.2)

GFASII is operated by Infrastructure Development Institute (IDI)-Japan <u>http://gfas.internationalfloodnetwork.org/n-gfas-web/PC/frmMain.aspx</u>



72h Probable Rainfall (7:00pm, Oct. 6 to 7:00pm, Oct. 9 JST)

72h Accumulated Rainfall (7:00pm, Oct. 6 to 7:00pm, Oct. 9 JST)





一般社団法人 国際建設技術協会 Infrastructure Development Institute - Japan